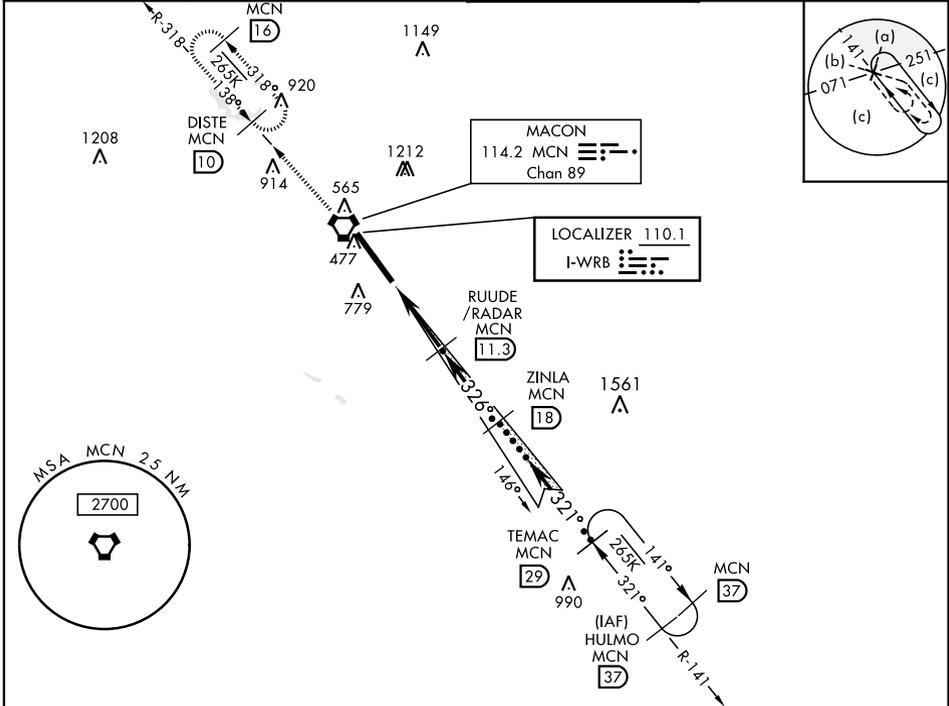


HI-ILS or LOC RWY 33

LOC I-WRB 110.1	APCH CRS 326°	Rwy Ldg 12,001 THRE 274 Arprt Elev 294	JAL-442 [USAF]	ROBINS AFB (KWRB)
* When ALS inop, increase RVR to 40 and vis to ¾ mile. ** When ALS inop, increase CAT CD RVR to 60 and vis to 1 ¼ miles. *** Circling not authorized W of Rwy 15-33.				ALSF-1
MISSED APPROACH: Climb to 2600 to MCN VORTAC then out MCN R-318 to DISTE and hold.				

ATIS 119.475 273.475	ATLANTA APP CON 124.2 279.6	ROBINS TOWER 133.225 257.975	GND CON 121.85 275.8
--------------------------------	---------------------------------------	--	--------------------------------

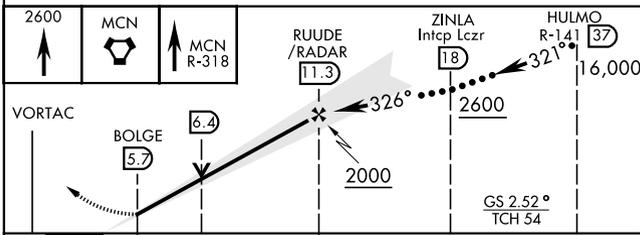


SE-4, 25 FEB 2021 to 25 MAR 2021

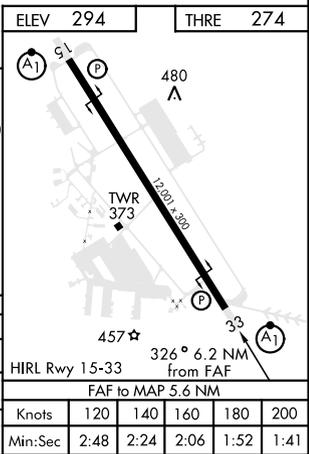
SE-4, 25 FEB 2021 to 25 MAR 2021

DME REQUIRED for LOC

EMERG SAFE ALT 100 NM 3700 FROM "MCN" VORTAC



CATEGORY	C	D	E
S-ILS 33*	473/24	200 (200-½)	
S-LOC 33**	680/40	407 (400-¾)	
CIRCLING ***	840-1 ½ 546 (600-1½)	960-2 666 (700-2)	1100-2 ¾ 806 (900-2¾)



WARNER ROBINS, GEORGIA	32° 38' N-83° 36' W	ROBINS AFB (KWRB)
------------------------	---------------------	-------------------

Amdt 6 28FEB19

HI-ILS or LOC RWY 33

